

Now available through the Eastern Transportation Coalition Traffic Data Marketplace (ETC-TDM)

Your Interactive Platform for Measuring Transportation

StreetLight is not a model, a report, or a static heatmap. It's a self-serve platform that lets users ask mobility questions and get the answers within minutes. We think it's revolutionary.

Get instant access to traffic metrics for any road, without sensors.

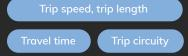
Place a gate on any road — or 50,000 roads or more — and get accurate AADT and trip attributes for vehicles passing through each gate.

Select locations or draw your own "zones," and analyze travel patterns between them. Visualize and solve complex transportation problems virtually on the fly.

FUNDAMENTAL ANALYTICS



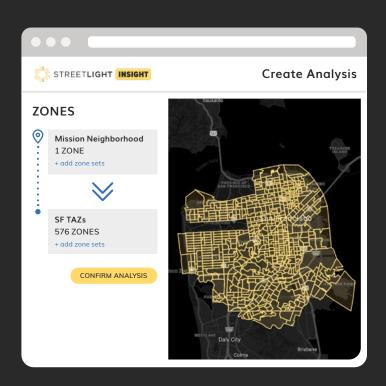
TRIP ATTRIBUTES



TRAVELER ATTRIBUTES

Inferred trip purpose

Demographics



MODES







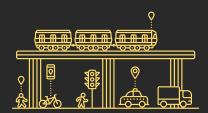








Big Data powered answers to your biggest problems INDUSTRY USE CASES



TRANSPORTATION PLANNING

Active Transportation

Before & After Studies

Congestion Studies

Emergency Response Planning

Event & Tourism Studies

Freight Studies

Last Mile Studies

Travel Demand Management



TRAFFIC ENGINEERING & OPERATIONS

Congestion Studies

Corridor Studies

Travel Time

Turning Movements

Safety

Circuity



SMART CITIES & NEW MOBILITY

Before & After Studies

Greenhouse Gas Emissions & VMT

EV Infrastructure Deployment

New Mobility Deployment

Ride Hailing & Delivery Studies

Social Equity

Travel Demand Management

OUR PLATFORM







StreetLight's proprietary data processing engine, Route Science®, transforms trillions of mobility data points over time into standard transportation metrics for vehicular, transit, bicycling and pedestrian travel, available 24/7 via our interactive platform, StreetLight InSight®.



Can we help you achieve your mobility mission?

Contact us for more information at: etc-tdm@streetlightdata.com